3D Ultra Long Range Terrestrial Laser Scanner with Online Waveform Processing

- better than 6,000 m measurement range
- exceptionally well suited for measuring snowy and icy terrain
- wide field of view, 60° x 360°
- high speed data acquisition up to 222,000 meas. / second
- high accuracy, high precision ranging based on echo digitization and online waveform processing
- multiple target capability unlimited number of targets
- optional waveform data output
- built-in calibrated digital camera
- on-board inclination sensors
- integrated L1 GPS receiver with antenna
- integrated compass
- built-in SSD drive storage
- compact and rugged design
- advanced camera options

This 3D VZ-Line Laser Scanner offers superior and unrivaled long range reflectorless measurement performance of more than 6,000 m.

RIEGL's unique V-Line technology is based on echo digitization and online waveform processing, which means that the VZ-6000 operates even in poor visibility and demanding multi target situations caused by dust, haze, rain, snow.

Due to its laser wavelength the instrument is exceptionally wellsuited for measuring snowy and icy terrain.

Modes of Operation:

- stand-alone operation with integrated graphical user interface via 7[°] touchscreen
- remote control via VNC Viewer with any standard tablet PC or other mobile device via WiFi
- remote operation with RiSCAN PRO on a notebook via LAN or WiFi connection
- customized operation by third party tools / applications based on *RIEGL's* well documented interfaces and scanner libraries (e.g., RiVLib).

Typical applications include

- Topography & Mining
- Glacier Mapping
- Snow Field Monitoring
- Long Range Monitoring
- Civil Engineering
- Archaeology



visit our website www.riegl.com

Terrestrial Laser Scanning

VZ®-6000 Key Features and Components



Ultra Long Range Performance

The High-Speed, High-Resolution 3D Laser Scanner *RIEGL* VZ-6000 offers an ultra long range of more than 6,000 m and a wide field of view of 60° vertical and 360° horizontal.

The high accuracy and reliability of range measurement performance is based on *RIEGL*'s unique V-Line technology of echo digitization and online waveform processing. Extreme long range measurements can be achieved even with poor visibility and demanding multi target situations caused by dust, haze, rain, snow, etc.

Built-in Camera

A built-in calibrated 5-Megapixel camera capturing images deflected by the laser mirror enables coverage of the entire field of view with an appropriate number of high resolution images automatically stitched together to create a high resolution panorama image. This panorama image, in combination with precise 3D measurements produced by the VZ-6000, enables the creation of photorealistic virtual models for geological and geotechnical investigations, avalanche research, geomorphology, and geological features.

Waveform Data Output Option

The digitized echo signals, also known as waveform data, acquired by the *RIEGL* VZ-6000 are the basis for waveform analysis. This data is provided via the optionally available waveform data output and accessible with the associated *RIEGL* software library RIWAVELib for investigations and research on multi target situations based on the digital waveform data samples of the target echoes.

Compatible Software Packages

The *RIEGL* VZ-6000 is compatible with the *RIEGL* software package RISCAN PRO for terrestrial laser scanning, *RIEGL*'s interface library RiVLib, as well as the workflow-optimizing software packages, e.g., RiMINING. The optional software plugin RiMTA TLS provides automatic assignment of the scan data to the correct MTA zone in multiple time around situations.

Supported Registration Methods

Direct Geo-Referencing

- integrated GPS receiver (L1) connected
- external high-end RTK GNSS receiver connected
- integrated compass, accuracy typ. 1° (one sigma value, available for vertical scanner setup position)
- on-board inclination sensors (tilt range $\pm 10^\circ\!,$ accuracy typ. $\pm 0.008^\circ\!)$

GNSS Traversing

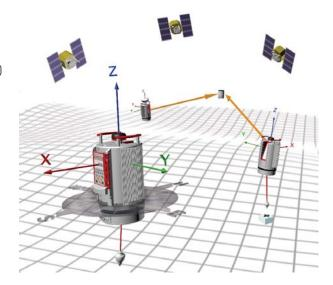
- GNSS position (RTK or autonomous)
- on-board inclination sensors
- automatic acquisition of well known remote target (reflector)

Free Stationing

 fast fine scanning of reflectors for precise determination of scanner position using control points

Backsighting

- setup on well known point
- on-board inclination sensors
- precise fine scanning of well known remote target (reflector)



Operating Elements and Connectors RIEGL VZ®-6000



All dimensions in mm.

Communication and Interfaces

- LAN port 10/100/1000 MBit/sec within base
- integrated WLAN interface with high-gain antenna
- USB 2.0 for connecting an external digital camera
- connector for GPS antenna
- two external power supply ports
- connector for external GPS synchronization pulse (1PPS)
- connector for external GNSS receiver



connector for external GNSS receiver

mounting points (3x) and mounting threads inserts (2x) for external digital camera

USB and DC power connector for digital camera

connector for GPS antenna (internal receiver) desiccant cartridge

WLAN antenna

Scan Data Storage

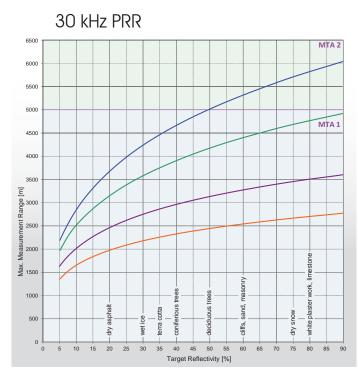
- internal 80 GBytes SSD (Solid State Disc) (2 GBytes reserved for the operating system)
- external storage devices (USB flash drives or external hard drives) via USB 2.0 interface



USB 2.0 slot for external storage devices

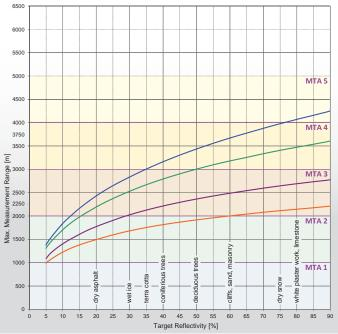
standard clear atmosphere: visibility 23 km

- clear atmosphere: visibility 15 km
- light haze: visibility 8 km
- medium haze: visibility 5 km



50 kHz PRR 6500 MTA 3 6000 MTA 2 5500 5000 4500 4000 3500 e 3000 MTA 1 lent 2500 Measu 2000 Xey 1500 imest nasonrv work, 1000 e plaster sand, asphalt rious cotta OUS Nor 500 terra cliffs, white ζīp wet coni leci ξþ 0 + 0 5 10 15 20 25 30 35 40 45 50 55 60 65 70 75 80 85 90 Target Reflectivity [%]

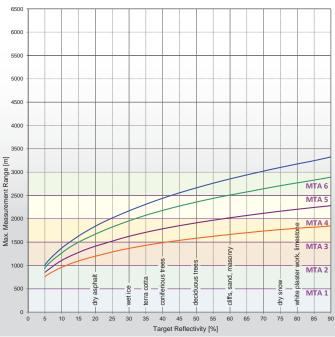




The following conditions are assumed:

- flat target larger than footprint of the laser beam
- perpendicular angle of incidence
- average brightness
- ambiguity resolved by post processing with RiMTA 3D

300 kHz PRR



MTA zones:

MTA 1: no ambiguity / 1 pulse "in the air" MTA 2: 2 pulses "in the air" MTA x: x pulses "in the air"

User Friendly Operation

Z-6000

CEO

User-Friendly and Efficient Operation and Acquisition Workflow

Operation is easy with the integrated graphical user interface via 7" touchscreen, or by remote control of the scanner via VNC Viewer with any tablet PC or mobile device via WiFi connection.

Highly efficient scan data acquisition and global registration is supported by on-board inclination sensors, integrated L1 GPS receiver, an interface



for a high-end external GNSS receiver on top of the scanner, a digital compass and built-in SSD data storage media. With a visual project overview of acquired scan data, it is possible to ensure complete data coverage or check the progress of a project as it is acquired.

The system provides a number of useful features that help to make the user experience better overall. One of these features is the ability to schedule scans to be acquired fully automatically on a regularly defined time interval which is useful for capturing 4D (3D time-lapse) datasets without direct supervision of the system.

Power Supply

- ntelligent power supply management, up to three independent external power sources can be connected simultaneously for uninterrupted operation
- reliable under- and over voltage protection
- wide external voltage supply range 11-32 V DC
- power consumption typ. 75 W (max. 90 W)
- LED indicators for power status

Camera Capabilities

Advanced Camera Support Capability

The VZ-Line of scanners has been updated with advanced camera support capability. Utilizing a specialized interface and a universal mount system, *RIEGL* is able to provide support for a wide variety of industrial cameras in standalone operation. This development enables the VZ-6000 to **directly control**, **operate and acquire images from RGB**, **Thermal**, **Industrial and a number of other camera systems and types** without complex cabling, connections or the need of an external laptop. With simplified mount integrations, it is now possible to acquire advanced images from state-of-the-art camera technologies simply using *RIEGL* Terrestrial Laser Scanners.

Technical Data *RIEGL* VZ[®]-6000

Laser Product Classification

United States: Complies for instruments delivered into the United States: Complies with 21 CFR 1040.10 and 1040.11 except for deviations pursuant to Laser Notice No. 50, dated June 24, 2007

Range Measurement Performance ¹⁾ Measuring Principle

Mode of operation

Class 3B Laser Product according to IEC60825-1:2007



time of flight measurement, echo signal digitization, online full waveform analysis, full waveform export capability (optional) single pulse ranging

Laser Pulse Repetition Rate PRR (peak) $^{2)}$	30 kHz	50 kHz	150 kHz	300 kHz
Effective Measurement Rate (meas./sec) ²⁾	23,000	37,000	113,000	222,000
Max. Measurement Range ³⁾ natural targets $\rho \ge 90$ % natural targets $\rho \ge 20$ %	6,000 m ⁴⁾ 3,600 m	6,000 m ⁴⁾ 3,600 m ⁴⁾	4,200 m ⁴⁾ 2,400 m ⁴⁾	3,300 m ⁴⁾ 1,800 m ⁴⁾
Max. Number of Targets per Pulse		practically	unlimited ⁵⁾	
NOHD (Nominal Ocular Hazard Distance) ⁶⁾ ENOHD (Extended Nominal Ocular Hazard Distance) ⁶⁾	85 m 1,050 m	85 m 1,050 m	45 m 690 m	28 m 245 m
ccuracy ^{7) 9)} recision ^{7) 9)} linimum Range aser Wavelength	15 mm 10 mm 5 m near infrared			
aser Beam Divergence aser Beam Footprint (Gaussian Beam Definition)	0.12 mrad ¹⁰⁾ 15 mm @ exit, 60 mm @ 500 m, 120 mm @ 1000 m, 240 mm @ 2000 m			
 With online waveform processing. Rounded values, selectable by measurement program. Typical values for average conditions. Maximum range is specified for flat targets with size in excess of the laser beam diameter, perpendicular angle of incidence and for atmospheric visibility of 23 km. In bright sunlight, the operational range may be considerably shorter than under an overcast sky. Ambiguity to be resolved by post-processing. 	 6) (E)NOHD values only applicable for 3D scan patterns with minimum angular stepwidths ≥ 0.01 degree. Rectangular scan patterns with angular stepwidths < 0.01 degree and/or line scans (2D scans) have high (E)NOHD values. 7) Accuracy is the degree of conformity of a measured quantity to its actual (true) value. 8) Precision, also called reproducibility or repeatability, is the degree to which further measurements show the same result. 9) One sigma @ 150 m range under <i>RIEGL</i> test conditions. 10) Measured at the 1/e² points. 0.12 miad corresponds to an increase of 12 mm of beam diameter per 100 m distance. 			
Scanner Performance	Vertical (Line) Scan lightweight mirror ratation (accillation (atom by atom			izontal (Frame) Scan Iting head
ield of View (selectable)	rotating / oscillating / step-by-step total 60° (+30° / -30°) max. 360° 100°/sec to 14,400°/sec (+ 20 rotations/sec), full FOV 0°/sec to 60°/sec ¹⁰⁾			
ican Speed (selectable) Angular Step Width Δ 9 (vertical), Δ ϕ (horizontal)	$\begin{array}{llllllllllllllllllllllllllllllllllll$			
Angle Measurement Resolution	better 0.0005° (1.8 arcsec) better 0.0005° (1.8 arcs			
nclination Sensors GNSS Receiver	integrated, for vertical scanner setup position, details see page 2 integrated, L1, with antenna			
Compass	integrated, for vertical scanner setup position, details see page 2			
aser Plummet	integrated			
nternal Sync Timer	integrated, for real-time synchronized time stamping of scan data			
can Sync (optional)	scanner rotation synchronization providing digitized echo signal information for specific target echoes			
/aveform Data Output (optional))) Frame scan can be disabled, providing 2D scanner operation.				
	nj teletasle.			
General Technical Data Power Supply Input Voltage / Power Consumption	11 - 32 \/ DC / t	ıp. 75 W (max. 90 W	'n	
Aain Dimensions / Weight	248 x 226 x 450 mm (length x width x height), approx. 14.5 kg			
lumidity / Protection Class	max. 80 % non condensing @ $+31^{\circ}$ C / IP64, dust- and splash-proof			
emperature Range				
Storage / Operation	-10° C up to $+50^{\circ}$ C / 0°C up to $+40^{\circ}$ C (standard operation)			
Low Temperature Operation ¹²⁾	-20°C: continuous scanning operation if instrument is powered on while internal temperature is at or above 0°C and still air			
ntegrated Digital Camera	field of view 7.2°x5.5° (v x h) resolution 2560 x 1920 pixels (5 Mpixel), automatic exposure control			
Display	7" WVGA (800 x 480) color			
	capacitive touchscreen, full operation control for stand alone usage			
	12) Insulating the scanner with appropriate material will enable operation at even lower temperatures.			



RIEGEL Laser Measurement Systems GmbH Riedenburgstraße 48 3580 Horn, Austria Phone: +43 2982 4211 | Fax: +43 2982 4210 office@riegl.co.at www.riegl.com RIEGL USA Inc. Orlando, Florida | info@rieglusa.com | www.rieglusa.com RIEGL Japan Ltd. Tokyo, Japan | info@riegl-japan.co.jp | www.riegl-japan.co.jp

RIEGL China Ltd. Beijing, China | info@riegl.cn | www.riegl.cn



Information contained herein is believed to be accurate and reliable. However, no responsibility is assumed by *RIEGL* for its use. Technical data are subject to change without notice.