



Extra long range laser scanner for all survey applications Fast > Accurate > Reliable



General

Size 390mm x 192mm x 318mm Weight 9.4kg, without battery or options

Battery Interchangeable, Li-ion 2.0 hours operation

Fine levelling 20"

Coarse levelling 1° over any tilt

Constant operating temp. 0 to +50°C (short exposure* -40° to +50°C)

Storage temp. -40° to $+70^{\circ}$ C

Compass¹ ±1°
Internal GPS L1
Quality certified ISO 9022
Protection class IP65 (IEC 60529)

Data recorder Onboard USB plus wireless ruggedised tablet controller

Mounting Internal 5%" UNC thread & Tbolt slots

GPS mount External 5%" UNC thread Carry case Customised case

Scanner

Maximum range[†] 2400m off reflector

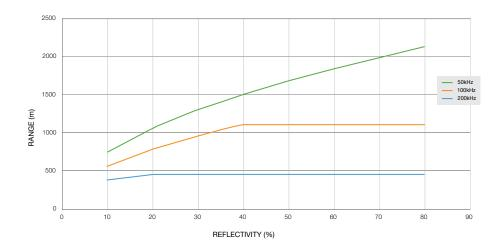
 $\begin{array}{lll} \mbox{Minimum range}^{\dagger} & 2.5\mbox{m} \\ \mbox{Range accuracy}^{\sharp} & 5\mbox{mm} \\ \mbox{Repeatability}^{\sharp} & \pm 4\mbox{mm} \\ \mbox{Exit aperture} & <8\mbox{mm} \\ \mbox{Beam divergence} & 0.25\mbox{mrad} \end{array}$

Acquisition rate 200kHz 100kHz 50kHz Product laser class Class 1 IEC60825-1:2014

Wavelength Near IR Intensity measurement Yes

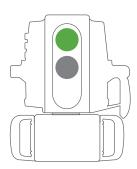
Angular step selectable 0.2° to 0.0125°

Angular scanning range 100° vertical (-40° to + 60° with no camera), 360° horizontal





TECHNICAL SPECIFICATIONS / I-SITE XR3



Digital Camera (Optional)

Type 20 MP CMOS HDR digital panoramic camera

Pixel resolution 147 MP

60° vertical, 360° horizontal Angular range

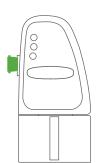
Acquired During laser scan Exposure control User definable

Lens Zeiss 28mm, with filter

Image render method Corrected image automatically rendered to scan

in I-Site Studio

Depth of field 5m to infinity



Telescope (Optional)

Angular range 80° vertical, 360° horizontal

Focal Range 5m to infinity

Focus control Electronic motorised focus

Objective aperture 28mm Magnification 14x Reticule Crosshair Field of view 3° in field ±5" Resolving power Minimum azimuth step 3.6"

Information subject to change. Correct at February 2017.

^{*} Time to perform a 20 minute scan.

¶ Assumes no metallic objects or magnetic field interference.

† Firing at 50kHz for high resolution scans. Based on returns from flat normal targets and good atmospheric conditions.

‡ Under Maptek test conditions at 65 metres.