high laser pulse repetition rate of up to 1.2 MHz

- high speed data acquisition with up to 500,000 measurements/sec
- eye safe operation at Laser Class 1
- wide field of view 100°x360°
- range up to 800 m, accuracy 5 mm
- high accuracy, high precision ranging based on echo digifization, online waveform processing, and multiple-time-around processing
- innovative processing architecture for data acquisition and simultaneous geo-referencing in real-time
- NEW automatic on-board registration
- easy to use easy to train (user friendly touchscreen interface single touch operation)
- user-developed apps via python software
- cloud connectivity via Wi-Fi and 3G/4G LTE
- fully compatible with the RIEGL VMZ Hybrid Mobile Laser Mapping System
- multiple target capability
- optional waveform data output
- orientation sensor for pose estimation
- integrated GNSS receiver

visit our website www.riegl.com The *RIEGL* VZ-400i is a cutting-edge 3D Laser Scanning System which combines a future-oriented, innovative new processing architecture and internet connectivity with *RIEGL*'s latest waveform processing LiDAR technology.

This real-time data flow is enabled through dual processing platforms: a dedicated processing system for data acquisition, waveform processing and system operations, and a second processing platform which enables automatic on-board registration, geo-referencing, and analysis to be executed simultaneously. The VZ-400i provides an integrated 3G/4G LTE modem, Wi-Fi, and Ethernet communications hardware.

With its integrated orientation sensor (MEMS IMU, compass, and barometer), the VZ-400i's up to 1200 kHz pulse repetition rate can be fully utilized in many environments and orientations. The system provides a high range of flexibility by supporting numerous external peripherals and accessories via its integrated USB ports and stable mounting points.

Typical applications include

- As-Built Surveying
- Architecture & Facade Measurement
- Archeology & Cultural Heritage Documentation
- Building Infrastructure Management (BIM)
- Forensics & Crash Scene Investigation
- City Modeling
- Tunnel Surveying
- Civil Engineering
- Forestry
- Research
- Monitoring



Terrestrial Laser Scanning

RIEGL VZ[®]-400i Optional Equipment and Software

Camera Option

A high-precision mount enables the integration of an optional DSLR camera. The camera can be easily integrated into the mount by means of two screws. Precise position and orientation of the camera is enabled by three supporting points. Power supply and a USB 3.0 interface are provided via the scanner directly. The combination of scanner, software, and camera results in photorealistic 3D data, exact identification of details, positions, and distance measurements, as well as a re-creation of any virtual point of view.

External GNSS Receiver with Bluetooth Connection

To support precise global scan data registration, the RIEGL VZ-400i offers an interface for a high-end external third party GNSS receiver that is to be mounted on top of the instrument. For smooth operation in the field, GNSS data is transferred to the scanner via Bluetooth transmission or cable.

Lightweight Carbon Tripod

RIEGL offers a lightweight carbon tripod to support a quick and smooth workflow in data acquisition.

Power Supply

via Rechargeable Batteries

The RIEGL VZ-400i can be connected to the following optionally available rechargeable batteries:

- >> RIEGL Add-On NiMH Rechargeable Battery RBNE 2210 (205 Wh)
- >> NiMH Battery (235 Wh)

Use of other battery types to be discussed with RIEGL support.

Waveform Data Output Option

The digitized echo signals, also known as full waveform data, acquired by the RIEGL VZ-400i are the basis for waveform analysis. This data is provided via

the optionally available waveform data output and accessible with the associated RIEGL software library RiWAVELib for advanced research and analysis of digital waveform data samples acquired in multiple-target situations.

RIEGL Software Packages

>> RISCAN PRO standard processing software for efficient data acquisition and registration in terrestrial laser scanning

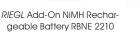
>> RiSOLVE

for automatic registration, colorization, and 2D-map generation

>> RiMINING

optimized workflow for open-pit mining



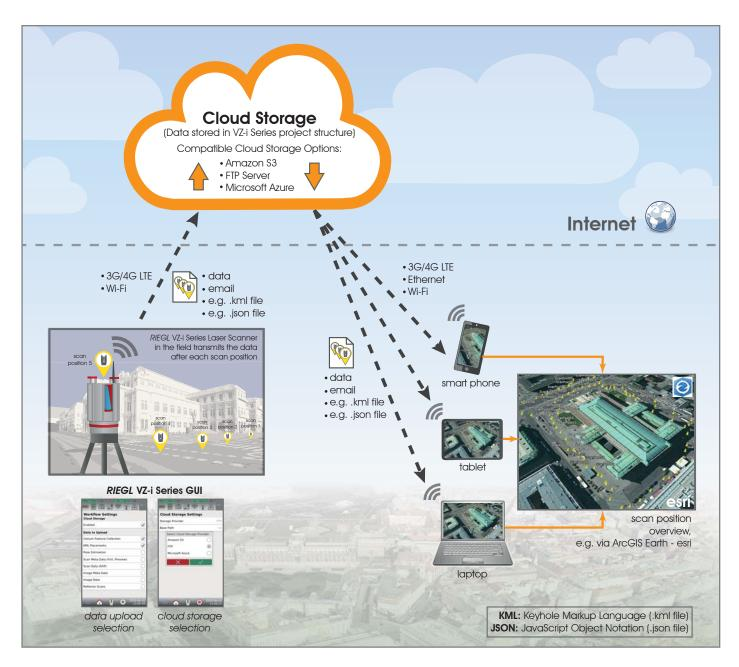




aeable Battery RBNE 2210

The *RIEGL* VZ-i Series provides cloud connectivity via either the 3G/4G LTE, Wi-Fi network, or LAN.

The content uploaded to, stored in, and downloaded from the cloud, as well as the appropriate cloud storage provider or FTP server are user definable. The defined data then is transferred to the cloud after finishing each scan. Supported cloud storage currently includes Amazon S3 and Microsoft Azure.



Transferable data includes:

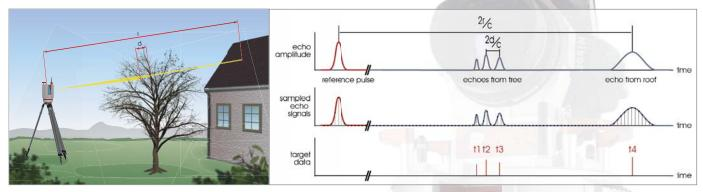
- >>> the scanner's position in WGS84 geographic coordinates as *.kml and *.json
- >> scan data preview as *.png image
- >> thumb-nails of the images as *.jpg
- >> scan data as *.rxp
- >> image data as *.jpg
- >> error messages

Please note: Adequate data transmission bandwidth is required.

RIEGL's sophisticated LiDAR technology is the basis for highly informative scan data. Every laser pulse received provides several attributes in addition to the range measurement information. By using different features and filters provided with the scanner's software, this information can be used to significantly improve the informative content of point clouds.

Multi Target Capability - the Basis for High Penetration Capability

Utilizing the pulsed time-of-flight method for laser range measurements, the VZ-400i enables determination of the range to all targets a single laser pulse is interacting with. Depending on the measurement program used, the maximum number of targets, which can be detected, is varying (4-15).



Pulse Shape Deviation Output

Even if the distance between two targets is too short to discriminate between the two echoes, valuable information about the pulse shape of the return pulse is given. That allows to discriminate whether the return echo originates from a single target or from two nearby targets. A simple thresholding with respect to the pulse shape information can remove most of the "invalid" points and keep only the reliable "real" targets.



original data




automatic selection of "invalid" points using the pulse shape deviation attribute information




data after elimination of the "invalid" points

Calibrated Reflectance Output

This feature allows displaying the scan data colored by range-independent reflectance of the scanned object for better data classification.



point cloud colored by the range-depending amplitude



Copyright RIEGL Laser Measurement Systems GmbH © 2017– All rights reserved.

Rain and Haze Penetration

Using deviation and reflectance filters, range measurements caused by rain drops and haze can be identified, selected, or deleted, resulting in a clear and clean point cloud of the relevant szene.





point cloud before filter application



automatically cleaned-up point cloud

VZ-400i – a NEW Standard in User-Friendliness

Operation & Remote Control

- >> Easy Operation of the *RIEGL* VZ-400i with the integrated Graphical User Interface (GUI) via touchscreen.
- >> Remote control via RIEGL VZ-i Series App on your device. The GUI of the laser scanner will be displayed on the screen of your smart device. Connect localy or from anywhere in the world.

The App is available for iOS (iPhone, iPad, iPad Touch), Android and Windows PC (32 and 64 Bit).





RIEGL VZ-i Series App

Scanner Motion Detection

Several pre-defined data acquisition workflows (e.g. Default, Forensics, OneTouch) are available. These **pre-defined workflows** allow the operation of the scanner by pushing just one icon on the screen per scan position. Once the tripod is re-arranged, a new scan position will automatically be generated. Modifications or creations of individual workflows to meet user specific requirements are possible.





select the appropriate scanning parameters and start the first scan move the scanner to the next scan position



Download now!

to start the next scan just press the START-button

User Applications

User developed applications (written in python software language) for further improvement of processing of surveying missions can be uploaded into the scanner.



RIEGL VMZ Hybrid Mobile Laser Mapping System


Mobilization of the RIEGL VZ-400i

The *RIEGL* VMZ Hybrid Mobile Laser Mapping System with fully integrated IMU/GNSS unit supports the VZ-400i scanner for kinematic data acquisition. A well proven platform design enables quick transition from mobile to terrestrial applications, and vice versa, without losing system calibration. Flexible installation options and fully integrated optional cameras complement this user-friendly solution.



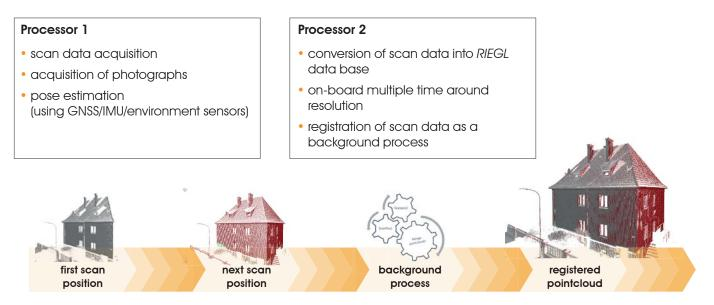
NEW Automatic On-board Registration

Matching point clouds of different scan positions (registration), has always been one of the most time-consuming tasks during the post processing of 3D scanning projects.



Scan data of a power plant, height scaled with grayscale overlay based on reflection

With two processors on-board, the *RIEGL* VZ-400i is able to perform different processes in real-time such as automatic on-board registration in parallel to the scan data acquisition.



RIEGL RISCAN PRO / RISOLVE Software

RISCAN PRO / RISOLVE enables a fully automatic registration and colorization of scan data. This stream-lined process enables an efficient and fast workflow to acquire, register and colorize 3D scan data. With additional tools for filtering, scene animation and measurements, a rapid turnaround of critical information is enabled.

Field Experience


The VZ-400i's high performance scanning technology provides high pulse repetition rates and high line scan speeds as well as user-friendliness, enabling a significant reduction of the scanning time in the field.




More than 500 scans (50mdeg) of approx. 5 km of downtown streets with adjoining buildings have been taken by just one operator within 8 hours of full acquisiton time in the field. The mission was executed during night, the data of the whole scene was acquired by taking individual scan positions with approx. 10 m distance in between.



RIEGL VZ-400i night scan

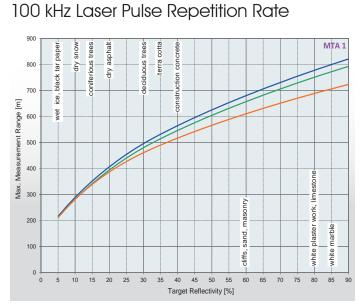


overview of scan positions (colored dots)

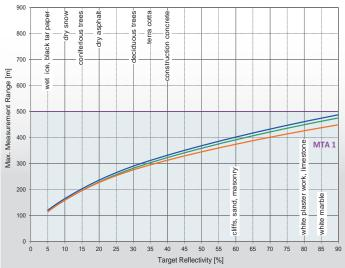


scan data detail, reflectance-scaled

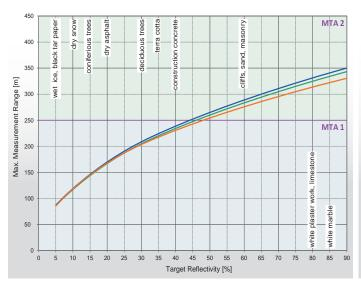
standard clear atmosphere: visibility 23 km
 clear atmosphere: visibility 15 km
 light haze: visibility 8 km



300 kHz Laser Pulse Repetition Rate



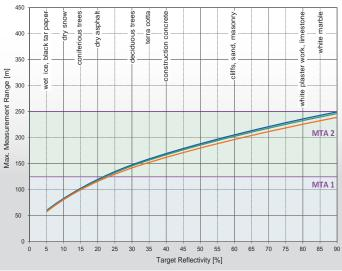
600 kHz Laser Pulse Repetition Rate



The following conditions are assumed:

- flat target larger than the footprint of the laser beam
- perpendicular angle of incidence
- average brightness
- ambiguity resolved by post processing within RiSCAN PRO

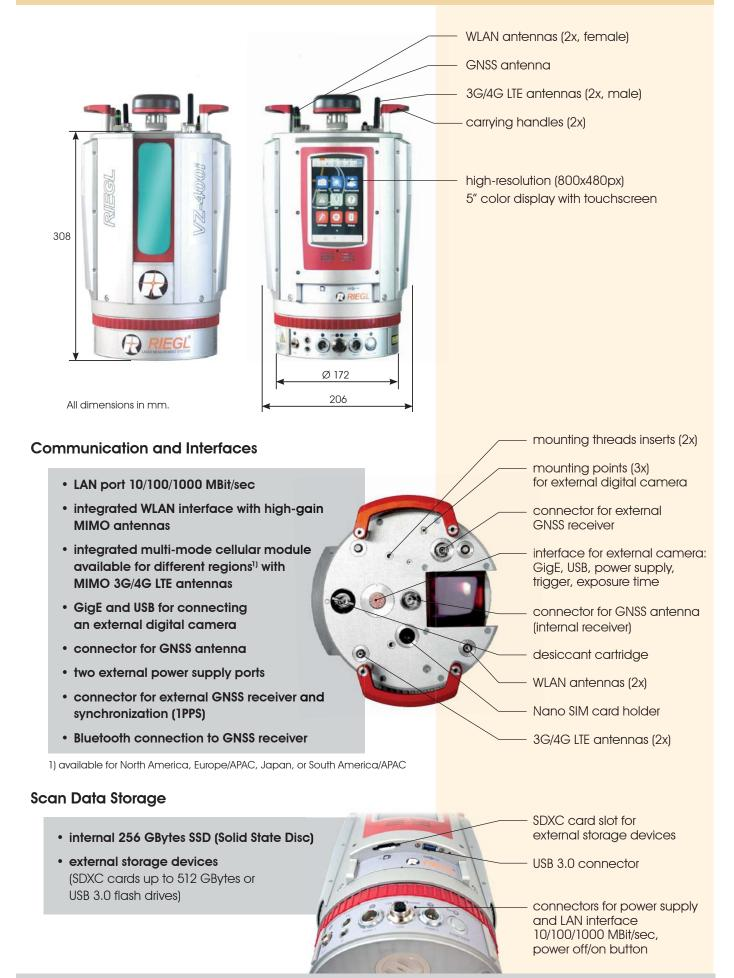
1200 kHz Laser Pulse Repetition Rate



MTA (Multiple Time Around) zones:

MTA 1: no ambiguity / 1 pulse "in the air" MTA 2: 2 pulses "in the air"

Operating Elements and Connectors RIEGL VZ®-400i



Copyright RIEGL Laser Measurement Systems GmbH © 2017– All rights reserved.

Laser Product Classification

Class 1 Laser Product according to IEC 60825-1:2014 The following clause applies for instruments delivered into the United States: Complies with 21 CFR 1040.10 and 1040.11 except for deviations pursuant to Laser Notice No. 50, dated June 24, 2007



Range Measurement Performance ¹⁾

Measuring Principle / Mode of Operation

time of flight measurement, echo signal digitization, online waveform processing, multiple-time-around processing, full waveform export capability (optional) / single pulse ranging

Laser Pulse Repetition Rate PRR (peak) ^{2) 3)}	100 kHz	300 kHz	600 kHz	1200 kHz
Effective Measurement Rate (meas./sec) ²⁾	42,000	125,000	250,000	500,000
Max. Measurement Range 4)				
natural targets $\rho \ge 90\%$	800 m	480 m	350 m	250 m
natural targets $\rho \ge 20 \%$	400 m	230 m	160 m	120 m
Minimum Range	1.5 m	1.2 m	0.5 m ⁵⁾	0.5 m ⁵⁾
Max. Number of Targets per Pulse 6)	15	15	8	4
Accuracy 7) 9)	5 mm			
	3 mm near infrared			
aser Wavelength	0.35 mrad ¹⁰⁾			
Laser Beam Divergence) With online waveform processing.		posified for vertical zenith	angles from 30 deg to 120 d	log rosp 00° vortical field of
 Rounded values. In order to minimize multiple-time-around issues it is crucial to carefully select the laser pulse repetition rate according to the application in question. Typical values for average conditions. Maximum range is specified for flat targets with size in excess of the laser beam diameter. 	 6) If more than one target is hit, the total laser transmitter power is split and, accordingly, the achieveable range is reduced. 7) Accuracy is the degree of conformity of a measured quantity to its actual (true) value. 8) Precision, also called reproducibility or repeatability, is the degree to which further measurements show 			
perpendicular angle of incidence, and for atmospheric visibility of 23 km. In bright sunlight, the max. range is shorter than under overcast sky.				
Scanner Performance	Vertical (Line) So	can	Horizontal (Frame) S	Scan
Scan Angle Range	total 100° (+60° / -40°) max. 360°			
Scanning Mechanism Scan Speed	rotating multi-facet mirror 3 lines/sec to 240 lines/sec 0°/sec to 150°/sec ¹²⁾			
Angular Step Width ¹¹⁾ Δ ϑ (vertical), $\Delta \phi$ (horizontal)	$0.0007^{\circ} \le \Delta \theta \le 0.6^{\circ} \qquad 0.0015^{\circ} \le \Delta \phi \le 0.62^{\circ}$			
	between consecuti		between consecutive sc	
Angle Measurement Resolution	better 0.0007 $^\circ$ (2.5 arcsec)	better 0.0005° (1.8 c	arcsec)
Orientation Sensors GNSS Receiver Laser Plummet Internal Sync Timer Scan Sync (optional) Waveform Data Output (optional) Cloud Storage Automatic On-board Registration	integrated 3-axis accelerometer, 3-axis gyroscope, 3-axis magnetometer (compass), barometer integrated L1, concurrent reception of GPS, GLONASS, Beidou integrated integrated, for real-time synchronized time stamping of scan data scanner rotation synchronization for operating several scanners providing digitized echo signal information for specific target echoes Amazon S3, FTP-Server, Microsoft Azure automatic scan data registration as background process			
11) Selectable.	12) Frame scan can b	be disabled, providing 2D	scanner operation.	
General Technical Data Power Supply Input Voltage / Consumption External Power Supply Main Dimensions Weight Humidity Protection Class Temperature Range Storage Operation Low Temperature Operation ¹³⁾	 11 - 34 V DC / typ. 54 W (max. 75 W) up to two independent external power sources can be connected for uninterrupted operation, in addition to the <i>RIEGL</i> add-on NiMH battery 206 mm x 308 mm (width x height) approx. 9.7 kg (with antennas) max. 80 % non condensing @ +31°C IP64, dust- and splash-proof -10°C up to +50°C 0°C up to +40°C: standard operation -20°C: continuous scanning operation if instrument is powered on while internal temperature is at or above 0°C and still air -40°C: scanning operation for about 20 minutes if instrument is powered or while internal temperature is at or above 15°C and still air 13) Insulating the scanner with appropriate material will enable operation at even lower temperatures. 			
	13) Insulating the sca	nner with appropriate mat	terial will enable operation at	even lower temperatures.



RIEGL Laser Measurement Systems GmbH

Riedenburgstraße 48 3580 Horn, Austria Phone: +43 2982 4211 | Fax: +43 2982 4210 office@riegl.co.at www.riegl.com

RIEGL USA Inc. Orlando, Florida | info@rieglusa.com | www.rieglusa.com **RIEGL Japan Ltd.** Tokyo, Japan | info@riegl-japan.co.jp | www.riegl-japan.co.jp

RIEGL China Ltd. Beijing, China | info@riegl.cn | www.riegl.cn



Copyright RIEGL Laser Measurement Systems GmbH © 2017– All rights reserved. Use of this data sheet other than for personal purposes requires RIEGL's written consent. This data sheet is compiled with care. However, errors cannot be fully excluded and alternations might be necessary.